

Planning Committee A

To be held on 5th September 2024

24/00282/REMM - Huntington South Moor, New Lane, Huntington

Reserved matters application for layout, scale, appearance, landscaping and access of 280 dwellings and associated infrastructure following outline planning permission 21/00305/OUTM.



Google Earth Aerial Image of Site Location









Outline Permission Drawing showing Development Areas and Building Heights – Plan and Extract

Proposed Site Layout Plan and Extract Plan

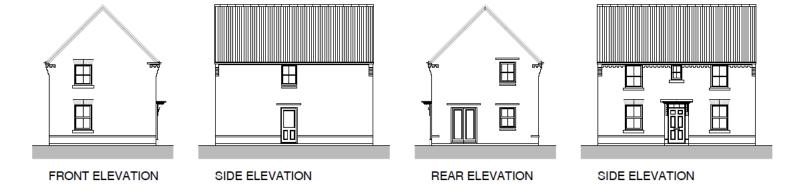






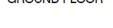


Hadley House Type









FIRST FLOOR



1:00 SCALE

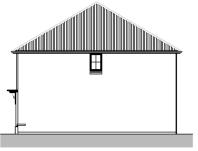
10m

Do not scale off this deading - Only Agoraid dissource to be taken from this deading. Displays besend on Colbarno Survey another existing second displays. Bell Display content subject to Site Survey, dissoulded Survey, Stoudured Survey, Stoudured Survey, and the Management of Statisting Requirement and Authorised reproduction from Orderance Survey Map with permission of the Controller of Her Majesty's Stationary Office. Crown Copyright reserved.

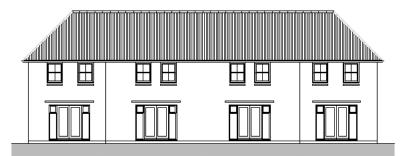


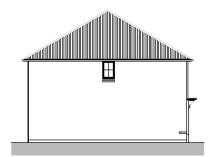
Primrose – Alder 2 Bed Terrace of 4





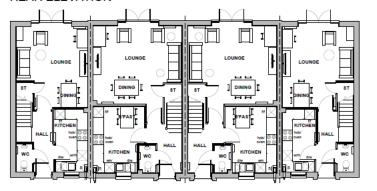
SIDE ELEVATION



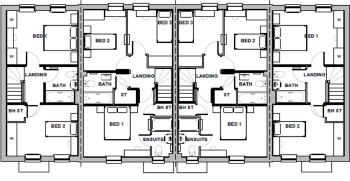


REAR ELEVATION

FRONT ELEVATION



SIDE ELEVATION



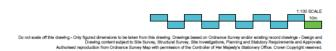
GROUND FLOOR



FIRST FLOOR



PRIMROSE-ALDER-ALDER-PRIMROSE (AS/AS/OP/OP)





Primrose – Oak – Tulip House Type









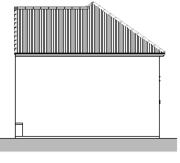
PRIMROSE-OAK-TULIP (AS/OP)





Radleigh House Type









FRONT ELEVATION

SIDE ELEVATION

REAR ELEVATION





GROUND FLOOR


FIRST FLOOR

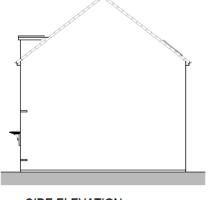



is off this drawing - Only figured dimensions to be taken from this drawing. Drawings based on Ordnance Survey and/or existing record drawings - Design and Design content subject to Site Survey, Structural Survey, Site Investigations, Pleaning and Stationary Office. Crown Copyright reserved. Authorised reproduction from Ordnance Survey Map with permission of the Control of He Majerity Stationary Office. Crown Copyright reserved.

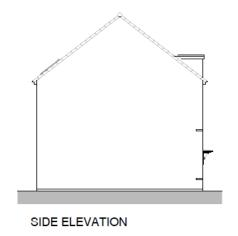


Sheringham House Type





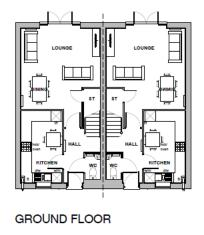




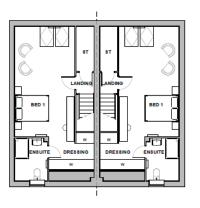
FRONT ELEVATION

SIDE ELEVATION

REAR ELEVATION





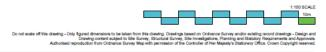


FIRST FLOOR

SECOND FLOOR



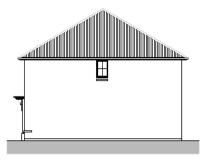




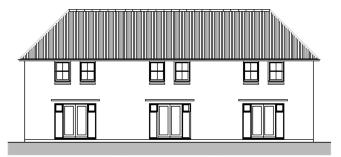
Alder House Type (As terrace of 3)



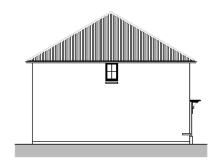
FRONT ELEVATION



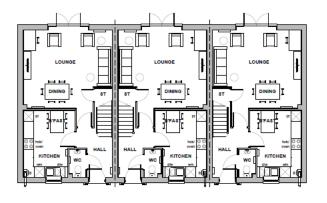
SIDE ELEVATION



REAR ELEVATION



SIDE ELEVATION



GROUND FLOOR



FIRST FLOOR



Do not scale off this drawing - Only figured dimensions to be taken from this drawing. Drawings based on Ordnance Survey and/or existing record drawings - Design and Drawing content subject to Site Survey, Structural Survey, Site Investigations, Pleaning and Statistary Requirements and Approvision.

Authorised reproduction from Ordnance Survey May with premission of the Controlled of the Makeying's Statistary of Sites. Come Copyright reserved.



Block A - Elevations

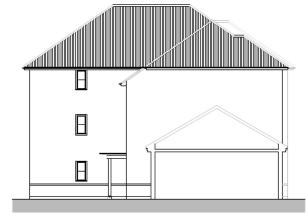




FRONT ELEVATION

FRONT ELEVATION





REAR ELEVATION

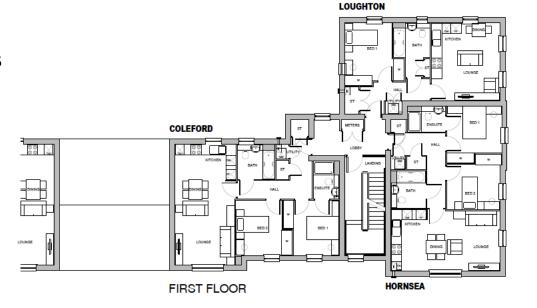
SIDE ELEVATION

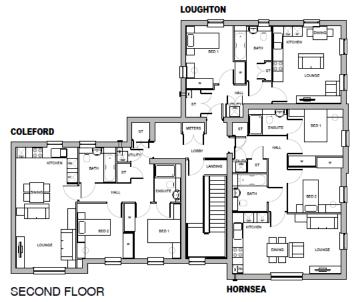


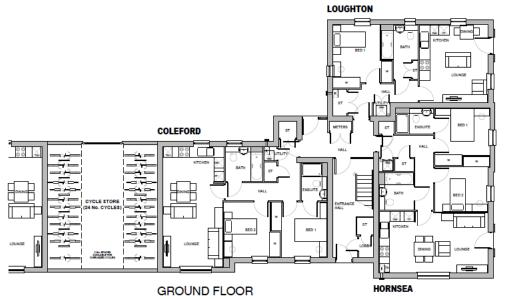
Do not scale off this drawing - Only figured dimensions to be taken from this drawing. Drawings based on Ordersons Survey and/or extra Control of the Administration of the Control of the



Block A – Floor Plans











CITY OF

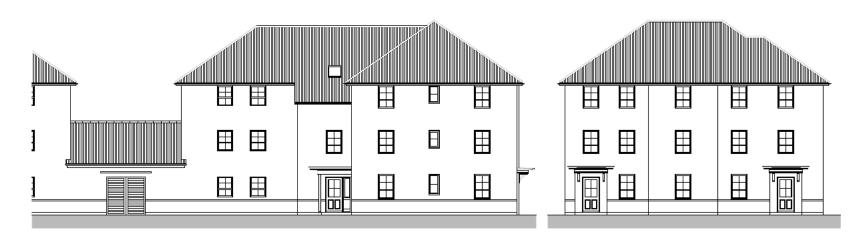
COUNCIL

BLOCK A (AS) - PLANS

Do not scale off this drawing - Only Signed discensions to be laten from this closuring. Drawings beard on Ordannos Survey and/or existing record drawings - Design and Design content subject to Site Sites, Other Sites Sites, Sites Investigation, Reversign and Statution (Separaments, and Approximate and Approximate Authorised reproduction from Ordannos Sites whey May pure presentation of the Control of the Majorishy Statution (Office, Other Organization records).

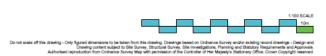
Block B – Proposed Elevations







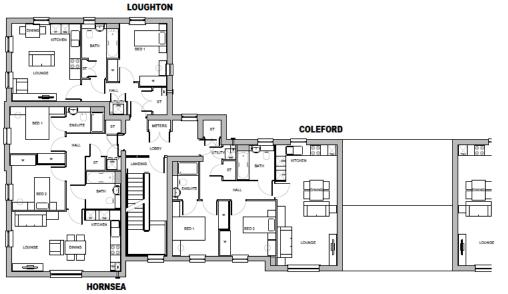
REAR ELEVATION

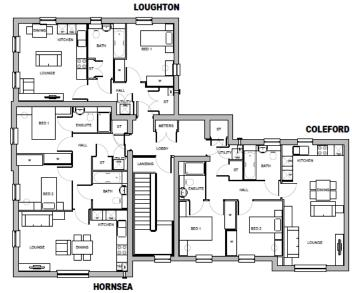


FRONT ELEVATION

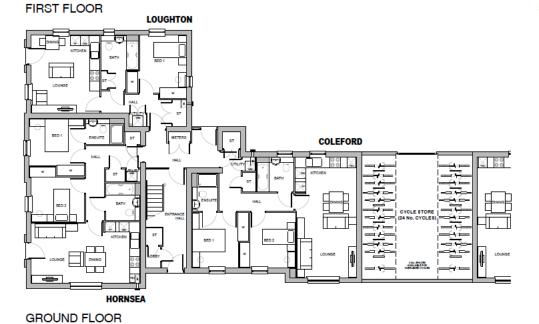


Block B - Floor Plans





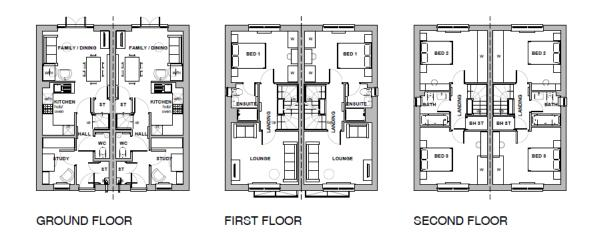
SECOND FLOOR





Kingston House Type







KINGSTON (AS/OP)



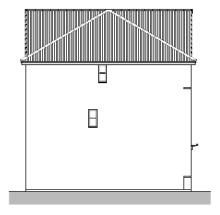


Kingston – Brentford House Type









FRONT ELEVATION SIDE ELEVATION

REAR ELEVATION

SIDE ELEVATION







GROUND FLOOR

FIRST FLOOR

SECOND FLOOR







BARRATT & DAVID WILSON HOMES B&DWH-KIT-BRE-A/O

HOUSETYPE PLANNING DRAWING

